

## ADDRESSING LAST-MILE CONNECTIVITY ISSUES IN URBAN TRANSPORTATION NETWORKS

#### Rajeev Ranjan

Research Scholar, K. K University, Nalanda, Bihar

Mr. Deepak Kumar

Assistant Professor, Department of Civil Engineering, , K. K University, Nalanda, Bihar

**Abstract** - Urban transportation networks often face significant challenges related to last-mile connectivity, which is the final leg of a commuter's journey from a transit hub to their destination. Addressing these issues is critical for enhancing the overall efficiency, accessibility, and user satisfaction of urban transit systems. This paper explores various strategies to improve last-mile connectivity in urban areas, focusing on a range of innovative solutions. These include the deployment of micro-mobility options such as escooters and bike-sharing programs, enhancements in pedestrian infrastructure, and the integration of digital platforms for seamless multimodal transit experiences.

The study draws on a combination of literature review, case studies, and empirical data to identify effective practices and evaluate the impact of these solutions. By examining successful implementations in cities around the world, this research highlights the benefits of micro-mobility solutions in reducing travel time, easing congestion, and lowering carbon emissions. Improvements in pedestrian infrastructure, such as safe sidewalks, crosswalks, and pedestrian-friendly street designs, are also shown to significantly enhance last-mile connectivity. Furthermore, the integration of digital platforms that offer real-time data and journey planning tools is discussed as a key factor in facilitating efficient and convenient multimodal transportation.

**Keywords:** Last-mile connectivity, Urban transportation, Micro-mobility, Bike-sharing programs.

#### 1 INTRODUCTION

#### 1.1 Background

Various methods of reasoning embraced metropolitan organizations to work on metropolitan convey ability. On the reserve side, extension of road establishment, streams and redesigns without really trying to hide transport are a part of the well known responses. A couple of metropolitan networks, have in like manner specific establishment to work with non-mechanized modes like cycling. Various metropolitan networks have furthermore actually executed or investigated various roads with respect to ship demand the leaders (TDM) game plans like stop up assessing, vehicle principles and leaving limits, to thrash vehicles. There are also occurrences of technique intercessions progressing higher inhabitance in vehicles like specific vehicle ways, high inhabitance vehicle

carpool paths and ride sharing. In any case, TDM plans are trying to execute in a calculated way and require creative mediations. There is no panacea to address the hardships in metropolitan transportability. Regardless, right methodologies, whatever point at executed as one, can help with easing up an enormous number of the issues. Arrangement in the investigation composing and among experts that upgrades in mass ventures, joined with progression of non-computerized modes, ease troubles in metropolitan can flexibility, especially in tremendous thick metropolitan networks.

### 1.2Brief Literature Survey

## 1.2.1 Worldwide Difficulties in Metropolitan Versatility

Rising incomes driving growth, mega cities in emerging nations are



experiencing significant challenges. In many large urban areas of India and China, the typical speed of street vehicles has dove to under 20 km/h (Gakenheimer 2002, Pucher 2007). This situation worsens, with average speeds dropping to below 10 km/h in numerous cases (Pucher 2007, Tiwari 2011). In central Beijing, the average motor vehicle speed decreased from 45km/h in 1994 to just 12 km/h in 2003, while the average car speed fell from 17km/h in 1994 to merely 9 km/h in 2003. In central Shanghai, average speeds range from 9 to 18km/h. (Pucher 2007). In Mumbai, the average speed of motor vehicles has dropped from 38 km/h in 1962 to just 15-20km/h in2007 (Dimitriou Gakenheimer2011). In Chennai Kolkata, average speeds have fallen to below 15 km/h (Pucher2007).

Such gridlock transforms into a issue when it financial decreases productivity and hence adverselv influences the city's reality. There are no strong assessments of the monetary costs of blockage in the rural, nevertheless, The monetary hardships due to blockage in the causing situation would be much higher, on a rate premise, as the issue is more limit diverged.

As indicated by viewpoint, stop up increases auto exhaust releases causing air defilement, which adds to huge ailments. Stresses over the impact of metropolitan vehicle on the individual fulfillment procuring importance (Mcclintock 2002, Krizek and Levinson 2005). To be sure, even in the made metropolitan regions with extraordinary mass ventures and for the most part lower people densities, there is growing concern over how automation and stop up degenerate the individual fulfillment. (Railing 2005, Midgley 2011).

## 2 CYCLING AS A VEHICLE MODE: ADVANTAGES AND LIMITS

Advantages issues in metropolitan versatility spotless, modest and effective method of transport for brief distance ventures, cycling might possibly diminish gridlock, parking spot prerequisites and street costs. By consuming extensively

less non-inexhaustible regular assets than mechanized transport modes.

since Besides. the spatial proficiency of bikes is near that of transports in blended rush hour gridlock mode (Public Exploration Board 1996). By giving proficient last mile network, it can likewise assume an imperative part in expanding public travel ridership (Rail2005, Dekoster and Schollaert1999, Heinen, Small and Maat2010, Rietveld2000). Subsequently expansion in the utilization of bike as a driving choice might possibly ease top hour blockage generally speaking.

## 3DELHI METRO: FOUNDATION AND RIDERSHIP ISSUES

## 3.1 Public vehicle in Delhi: Advancement and issues

Till 2002, ordinary transports were the pillar of the public vehicle framework in Delhi. However a worker rail7 framework is likewise in help, its ridership is extremely low because of restricted network inclusion. unfortunate recurrence and openness issues. Anticipating underground/raised mass travel had begun in Delhi during the 1950s. Delhi metro is broadly viewed as a designing example of overcoming adversity for its quality development with no time or cost overwhelms. Anyway ridership numbers keep on being not exactly anticipated.

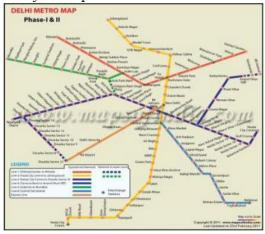


Figure 3.1 Delhi Metro-rail Map



# Modal Split in Delhi Cycle rickshaw 9% Commuter train 1% Metro 7% Autorickshaw 5%

Figure 3.2 Modular Split in Delhi (2012)

Top limit plan thought requirement frameworks. Genuine pinnacle ho significantly extended planned limit. Genuine pinnacle when contrasted with plan limit.

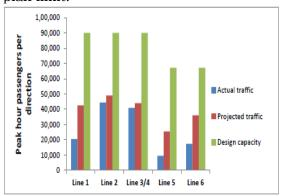
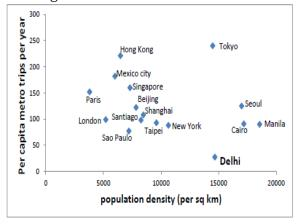


Figure 3.3 Top hour Ridership

In light of an enormous example of urban communities of various sizes, the writing proposes presence connection populace thickness notwithstanding a high populace thickness, contrast with most enormous urban communities created creating scene.



#### **Social Science Journal**

## Figure 3.4 Metro Ridership and Populace Thickness: Global Correlation

As referred to in the endeavor reports (Functions 1998) dispersal around t excursions journeys are significantly longer than 20km.

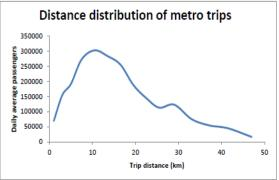


Figure 3.5 Distance Circulation of Delhi Metro Excursions (Sept 2012)

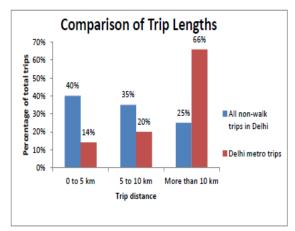


Figure 3.6 Examination of Metro Excursion length opposite all Non-walk Outings in Delhi

A global correlation of normal excursion huge metro frameworks all over the planet shows that outing significantly longer than the run of the mill trip lengths on a metro framework (Figure).

Metro clients in Delhi clearly really like to utilize it basically for longer outings. This, thusly, recommends that Delhi metro experiences a few serious hindrances vis-àvis different modes (transport, cruisers, vehicles) for brief distance trips.



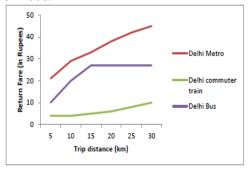
## 

Figure 3.7 Normal Metro Excursion Length: Worldwide Correlation

A metro trip is gone before and prevailed outing to finish a beginning to objective excursion. The expense, solace and proficiency а significant component influencing travel frequently lopsided measure of time, cash and exertion of a mass travel based drive. Suburbanites can arrive at strolling, transport, vehicle. On the off chance that there are no decent choices for a non-walk last-mile trip, numerous suburbanites, need versus transport/cruiser/vehicle excursion outing might be expected for transport and vehicle/engine cycle.

## 3.2 Metro Costs, Last-Mile Cost and Metro Ridership

Near tolls, as an element of outing various vehicle are displayed in Figure. Relative multitude of modes. Besides, when contrasted with a transport trip, a metro outing might require an extra keep going mile stumble on one or the flip side of the excursion significantly costlier. However suburbanite least expensive, its extremely low (under 1%) predominantly because of restricted organization and unfortunate openness.



#### Social Science Journal

# Figure 3.8 Delhi Metro Admissions when Contrasted with Transport and Suburbanite Rail

Comprehensive passages have a more grounded relationship tolls. Subsequently, explorers diminishes, frameworks cost serious visà-vis different modes as well as the other way around.

## 3.3 Strategy Examination and Suggestions

#### 3.3.1 Feeder Buses

DMRC has separated transport courses into a couple of bunches and chooses the transport administrators through a serious offering process. The transport administrators are liable for getting, working and keeping up with transports. DMRC assists the administrators with purchasing transports through a settlement ahead of time which is recuperated.

The arrangement of DMRC is to ensure that feeder administrations are monetarily feasible. By virtue of this guideline. Different offices or confidential players can't work administrations except if acquire approval do as such. We feature examination transports less expensive choices associations. Consequently prompting an expansion in net incomes for the metro administrator regardless of any sponsorship/additional interest in feeder transports.

The unwavering quality recurrence of transport administrations are vital. Thus, accentuation ought to be put on furnishing more modest transports with high recurrence administrations and not many stops. Accentuation ought to be further developing feeder administrations in local locations, as a large portion of the business/office regions are nearer for the most part very much. The new drive by DMRC to improve the transport armada to 400 is a positive development yet more transports should be presented courses as idle interest for feeder transports ought to likewise carry out admission mix and transports and metro administrations at the appropriate time.



## 3.3.2 Cycling Strategy Suggestions for Last-Mile

Designated foundation ought to be created energize the decision. In any case, framework like devoted cycling tracks, isolated cycling paths and cyclefriendly convergences ought to be created in private rural quantity excursions getting the fundamental land ought to be moderately simpler.

Progression structure, in enabling a change from cruisers t too concerning beginning to end trips. Pedelecs have become exceptionally well known in countries. The prosperity some portion of these bikes wouldn't be an issue with most prominent speed regulationat the gathering stage.

Over half of Delhi's populace lives in unapproved states as well as ghetto bunches. Civil specialists could use the regularization interaction for unapproved states to advance.

#### 3.3.3 Para-Transits

However very expensive, cycle-cart and auto-cart are the most broadly utilized administrations, furnished individual confidential administrators insignificant guideline. A with evaluating and wellbeing related guideline of the auto-carts exists yet isn't exceptionally successful. Cycle-carts are prohibited from working in specific regions. In any case there is basically no guideline of their activity, passages and Notwithstanding stopping. issues with dependability connected cheating, these paratransits assume a significant part in giving business sector last-mile administrations. traveled Notwithstanding, government ought to work with and really manage a few parts of these administrations like stopping, charges and wellbeing. Numerous metro stations have reserved parking spot for these carts however execution is as yet poor.

#### 3.3.4 Park and Ride

Park-and-ride administrations, particularly for vehicles, assume an exceptionally restricted part in a thick. Create cycling/walking structure little by

little confined to simply provincial stations.

#### 3.3.5 Strolling Framework

Delhi, by and large, has unfortunate walker foundation. Places around metro stations are no special case. Regardless of poor and perilous strolling conditions, individuals living nearby metro stations figure out how to stroll to the stations. Nonetheless, upgrades in common like covered foundation walkways, brightening and passerby signs could urge suburbanites to walk generally, deterring the requirement for a cruiser or feeder transport to arrive.

## 3.4 Last-Mile Comprehensive Travel Arranging

As obvious from the conversation, framework and administrations can increment travel ridership, however current travel arranging does exclude last-mile foundation plans. However the undertaking make a point by point evaluation about feeder transports, no monetary assessment or arrangement was made in the arrangement/report (Rituals 1998, Ceremonies 2005). No arranging is finished for last-mile strolling as well as cvcling framework. The erratic advancement of last-mile foundation, nearly as a reconsideration subsequent to dispatching of metro stations, can bring about some drawn out issues and shortcomings, for example, designing hardships; greater expense of retrofitting; scarcity of assets; and protection from movement conduct change with steady upgrades. Subsequently we propose strolling, transport framework ought to be arranged, supported and developed as a necessary piece of a metro framework.

In this section, we concentrate on the effect of keep going mile administrations. It draws out the way that an exorbitant and wasteful last-mile administration might make metro administrations huge part of workers, particularly in low-pay creating urban

In view of the bits of knowledge from this review, we recommend that itemized last-mile arranging and speculation ought to be incorporated as a



necessary piece venture to build its ridership and ensuing financial advantages. We likewise propose a basic model/way to deal with pick an ideal arrangement of last-mile venture choices for a metro rail organization. In any case, it is imperative to gauge the last-mile availability to further develop it.

#### 4 WRITING REVIEW AND INSPIRATION

This list is intended for between city examination normal an irregular example of roads. The consolidated walkability list esteem to the best circumstances for strolling.

Metropolitan structure is described in view of land-use blend, road availability, private thickness This record business. is metropolitan structure measures with network having twofold heaviness of the other three factors. There are likewise endeavors by an organization called Walk Score to concoct the records like Bicycle score and Travel score to quantify simple entry to different conveniences like organizations, stops and schools through different modes. These scores range from 0 to 100.

These records attempt to catch accessibility and solace of travel administration other than estimating land-use force more extensive goal to advance travel situated improvement. RITA makes a near estimation of openness by travel and vehicle with regards to time and solace, course inclusion, recurrence and limit of travels.

It is a lot less complex record when contrasted with American files like Hat. The PTAL positions regions/focal points in light of the powerful access time to the closest open vehicle. It estimates strolling time from a focal point to the open vehicle stop/station, unwavering quality of the help, number of administrations accessible inside the catchment and the typical holding up time. It thinks about all open vehicle modes and doesn't consider nature of administration like swarming and travel time.

Notwithstanding, there is not really any examination to quantify admittance to mass travel various

strolling, transports separately or on the general impact of various keep going openness of the stations. There exists no list to catch the openness of travel stations through a mix of various modes.

## 4.1Methodology and Data Collection 4.1.1 Methodology

Region of every is checked involving charts outspread far as possible in the event of an unbounded cell. All in all, structures in a similar group ought to have a typical feeder-transport pause and shouldn't have huge contrasts in strolling and cycling admittance to the travel station.

We register these lists for each group lastly take weighted normal (in view of populaces) of the multitude of bunches in the catchment of a travel station to dole out file worth.

For feeder transports travels, idea of successful time taken in arriving at the station utilizing а administrations. It incorporates time taken for getting to transport quit, pausing and voyaging time alongside an unwavering quality component. Here once more, we consider a scale from 0 to 100 with 100 relating to the degree of administration surpassing the base wanted norms.

#### 5 CONCLUSION

This examination endeavors to comprehend, evaluate and further develop travel improve the issues metropolitan portability. We embrace a training focused approach, first, by utilizing contextual investigations with genuine field information and reviews; and second by taking on a frameworks point of view in our examination to manage the intricacy. We utilize a wide assortment of demonstrating investigation devices like frameworks elements, enhancement and information representation, contingent upon necessities of the issue.

Viewed as proficient admittance to travel stations, we foster a system to pick and focus on an arrangement of strategies to advance suburbanite limitations. We likewise appear a frameworks elements recreation that it ought to be smarter to put public finances in cycling foundation



rather than bicycle sharing ventures to advance worker cycling over the long haul.

While bicycle sharing frameworks might extend the span of public vehicle and increment the quantity adequate nor fundamental in advancing cycling. On the other hand, high cycle modular offer might be accomplished and supported with a protected, broad and ceaselessly further developing cycling framework. Rather than spending public supports on bicycle share, regional authorities ought to put straightforwardly in cycling framework to establish a climate where cycling is an appealing driving choice.

## 5.1Results Legitimacy, Impediments and Ideas For Future Work

As this examination utilizes a scope of systems and different informational collections, we want to freely lay out outside and inner legitimacy of each review. As we use contextual analyses, outer legitimacy restricted urban communities having comparative central attributes.

In part 2, we recommend a system to pick and focus on strategies to advance worker cycling. What we recommend is a regulating, nonexclusive instrument to make strategies and it should be adjusted to explicit metropolitan settings. Further exploration ought to zero in on variation and utilization of this system in additional policymaking circumstances.

The toll catches data beginning, objective moves engaged with vehicle venture. Accessibility of information is a pre-essential passage strategy to survey worker interest. Consequently different urban communities ought to likewise gather this data charge empower a comparative investigation. It ought to be understood that our evaluation of worker depends just spatio-worldly examination of brief numerous different elements that might urge or deter suburbanites to change to cycling. Consequently, the future work ought to zero remembering more factors as well as vulnerability for request assessment.

#### 5.2Recommendations

#### 5.2.1 Long haul Suggestions

• Establishing of a Brought together Metropolitan Vehicle regarding

#### Social Science Journal

- arranging and venture getting Travel Situated Improvement.
- Rebalancing of interest in accordance with great expressions of the Public Metropolitan Vehicle Strategy, strolling, from street limit improvement plans in metropolitan districts.
- Beginning of a NMT Focal point of Significance, Vehicle good assistance to place assets into establishment.
- Individual by walking Plan Rules Brought together Center impending Indian Cycle Plan Rules in view of Dutch CROW Cycle Plan Manuals.
- A tremendous push towards more conspicuous road security, improvement Point of convergence of Significance and centers street challenges developing strolling.
- Nearby counseled to further develop street wellbeing in their field and to be associated with limited scope satisfactorily resourced neighborhood transport (strolling: cycling' public vehicle access) reviews, improvement, and street security plans
- First appearance of interest the executives plans to advance utilization of public vehicle, strolling and cycling, for example, street valuing, stricter leaving control, and taking out appropriations on fuel and leaving.

#### REFERENCES

- Acharya, Surya Raj. "Motorization and Urban Mobility in Developing Countries, Exploring Policy Options through Dynamic Simulation." Journal of the Eastern Asia Society for Transportation Studies, 2005: 4113-4128.
- Advani, Mukti, and GeetamTiwari. "Evaluation of public transport systems: case study of Delhi Metro." Kharagpur: TRIPP, IIT Delhi, 2005.
   Babalik-Sutcliffe, Ela. "Urban rail systems:
- Babalik-Sutcliffe, Ela. "Urban rail systems: Analysis of the factors behind success." Transport Reviews: A Transnational Transdisciplinary Journal 22, no. 4 (2002): 415-447
- 4. Banister, David. Unsustainable transportation. New York: Routledge, 2005.
- 5. Unsustainable transportation. New York: Routledge, 2005.
- Barter, Paul. The Status of Bicycles in Singapore. Position Paper Draft, Singapore: Clean Air Initiative Asia, 2008.
- Bertaud, Alain, and Harry W. Richardson. "Transit and Density: Atlanta, the United States and Western Europe." In Urban Sprawl in Western Europe and the United States, edited by Harry W. Richardson and Chang-Hee



- Christine Bae, 293-303. Burlington: Ashgate, 2004.
- 8. BikeBR. About BikeBR. 2012. http://brgov.com/bikebr/aboutW.htm (accessed Oct 2014).
- Black, Alan. Urban Mass Transportation Planning. New York: McGraw-Hill, 1995.
- 10. Blainey, Simon, Adrian Hickford, and John Preston. "Barriers to Passenger Rail Use: A Review of the Evidence." Transport Reviews: A Transnational Transdisciplinary Journal 32, no. 6 (2012): 675-696.
- 11.Brunsing, J. "Public transport and cycling: experience of modal integration in Germany." In The Greening of Urban Transport: Planning for Walking and Cycling in Western Cities, by R Tolley, 357-370. Chichester: Wiley, 1997.
- 12. Buehler, Ralph, and John Pucher. "Cycling to Sustainability in Amsterdam." Sustain: A Journal of Environmental and Sustainability issues, 2010: 35-40.
- 13. Buehler, Ralph, and John Pucher. "Cycling to work in 90 large American cities: new evidence on the role of bike paths and lanes." Transportation 39 (2012): 409-432.
- 14. Bureau of Transportation Statistics. National Transportation Statistics. Washington DC: US Department of Transport, 2011.
- 15. Burke, Mathew Ian, and Jennifer Bonham. "Rethinking oil depletion: what role can cycling really play in dispersed cities?" Australian Planner 47, no. 4 (2010): 272-283.
- 16. Cairo Metro. Statistics. n.d. http://cairometro.gov.eg/uipages/Statistics.asp x (accessed June 5, 2013).
- 17. Capital Bikeshare. http://www.capitalbikeshare.com/system-data. 24 Feb 2012. http://www.capitalbikeshare.com/accessed February 24, 2012).
- (accessed February 24, 2012).

  18. Cervero, Robert. The Transit Metropolis: A Global Enquiry. Washington DC: Island Press, 1998
- 19. Cervero, Robert, and Aaron Golub. "Informal public transport: a global perspective." In Urban transport in the developing world, edited by Harry T Dimitriou and Ralph Gakenheimer, 488-518. Northamton: Edward Elgar publishing, 2011.
- 20. Cheong, Choi Chik, and Raymond Toh. "Household Interview Surveys from 1997- 2008-A Decade of changing Travel Behaviors." Journeys, 2010: 52-61.
- 21. Conway, Michael. Analysing interventions for increasing bicycle commuting. Master's Thesis, Arcata, CA: Humboldt state university, 2012.
- 22. Cordeau, Jean-Francois, and Gilbert Laporte. "The dial-a-ride problem: models and algorithms." Annals of operations research 153, no. 1 (2007): 29-46.
- 23. Dekoster, J, and U Schollaert. Cycling: The way ahead for towns and cities. Brussels: European commission, 1999.
- 24. Delhi Government. ECONOMIC SURVEY OF DELHI, 2011-2012. New Delhi: Delhi Government, 2012.

- 25. DeMaio, Paul. "Bike-sharing: Its History, Models of Provision, and Future." Velocity 2009 Conference. Brussels, 2009.
- 26. DeMaio, Paul. "Smart bikes: Public transportation for the 21st century." Transportation Quarterly, 2003: 9-11.
- 27. DeMaio, Paul. "Will Smart Bikes Succeed as Public Transportation in the United States?" Journal of Public Transportation, 2004: 1-15.
- 28. Dimitriou, Harry T, and Ralph Gakenheimer. "Conclusions: emergent crucial themes." In Urban transport in the developing world, edited by Harry T Dimitriou and Ralph Gakenheimer, 589-604. Northamton, MA: Edward Elgar publishing, 2011.
- 29. Ellison, Richard, and Stephen Greaves. Travel time competitiveness of cycling in Sydney. Working paper, Institute of Transport and Logistics, University of Sydney, Sydney: Institute of Transport and Logistics, University of Sydney, 2011.
- 30. Ensor, Matthew, Jonathan Slason, and Chris Vallyon. Forecasting the benefits from providing an interface between cycling and public transport. Research Report, Wellington: NZ Transport Agency, 2010, 76 pp.
- 31. Filmer, Deon, and Lant H Pritchett. "Estimating Wealth Effects Without Expenditure Data—Or Tears: An Application To Educational Enrollments In States Of India." Demography 38, no. 1 (2001): 115-132.
- 32. Flyvbjerg, Bent, Mette K. Skamris Holm, and Soren L. Buhl. "How (In)accurate Are Demand Forecasts in Public Works Projects?: The Case of Transportation." Journal of the American Planning Association 71, no. 2 (2005): 131-146.
- 33. Frank, L D, et al. "The development of a walkability index: application to the Neighborhood Quality of Life Study." Br J Sports Medicine, Oct 2010: 924-33.
- 34. Gakenheimer, Ralph. Planning Transportation and Land Use for Cities in India. Cambridge, MA: Massachussetes Institute of Technology, 2002.
- 35. Gakenheimer, Ralph. "Six Startegic Decisions for Transportation in Mega-cities." In Mega-city Growth and the Future, by R. Gackenheimer, R.J. Fuchs and E. Brennan. New York: United Nations University Press, 1994.
- 36. Givoni, Moshe, and Piet Riveted. "The access journey to the railway station and its role in passengers' satisfaction with rail travel." Transport Policy 14, no. 5 (2007): 357-365.
- 37. Gupta, S, and M Agarwal. "Role of cycle rickshaws as a potential feeder mode to Delhi metro." Adelaide: Transportation research board, 2008.
- 38. Heinen, Eva. Bicycle commuting. Delft: Delft university press, 2011.
- 39. Heinen, Eva, Bert Van Wee, and KeesMaat. "Commuting by Bicycle: An Overview of the Literature." Transport Reviews: A Transnational Transdisciplinary Journal, 2010: 59-96.
- Transdisciplinary Journal, 2010: 59-96.
  40. Jacobsen, P L. "Safety in Numbers: More Walkers and bicyclists, safer walking and cycling." Inj. Prev., 2003: 205-9.